Location Composition

Category	0-3 MI	3-7 MI	7-10 MI
2010 Population	10,205	8,735	7,163
2010 Households	4,357	3,579	2,754
2010 Group Quarters	334	0	182

Λ	1	iss	io	nsca	ne:	Cultura	ΙB	rida	es
1 V	4	100	\cdot	Hoou	PO.	Caitaia		HUGG	-

Cultural Bridge	#HHIds	%HHIds
Home Personal Computer-HH Own	3,294	76%
Reading Books	2,403	55%
HH Uses Computer For Internet/E-mail	2,398	55%
McDonald's	2,383	55%
Watching Diet (Health/Weight)-Presently	2,327	53%
Controlling Diet		
Non-Presc-For Regular Headaches	2,231	51%
Heartburn/Indigestion Aids/Anti-Nausea-Use	2,167	50%

Getting Involved

This mission site is located in the Northern Region of the Alabama State Board of Mission. For more information about this need, contact the regional Church Planting Strategist: Otis Corbitt (ocorbitt@alsbom.org)

NOTES:

The Location Summary identifies the center of the smallest ring in the map above. The location data provides various types of identification to better describe the location. The GIS data can be used to map the location in Google maps or Google Earth.

The numbers in the Evangelscape communicate the most compelling reasons why this community needs churches and believers to intercede in missional prayer and activity. This community needs eternal transformation that only comes by way of the gospel and the working of the Holy Spirit.

Churchscape indicators reveal a snapshot of the extent of evangelical presence in the focus community.

Location Composition: Listed are the total number of people and the total number of households corresponding to each of the 3 bands indicated on the map on page one.

Cultural bridges are those characteristics that could be used to build relationships with people in the lifestyle group. Various activities, interests, or opinions represented among the consumer behavior characteristics of the lifestyle group offer ways for believers to build relationships with people in the lifestyle group and through that relationship impact them for Christ.

Reaching Scottsboro, Alabama

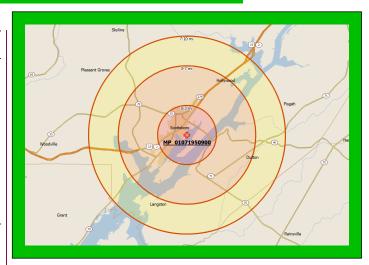
MISSION SITE DIGEST

Inside	
Location	1
Communities	2
Evangelscape	2
Lifestyles	3
Churchscape	3
Composition	4
Missionscape	4
Notes	4



During the night a vision appeared to Paul: a Macedonian man was standing and with pleading him. "Cross over to Macedonia and help us!" After he had seen the vision, we immediately made efforts to set out for Macedonia, concluding that God had called us to evangelize them.





This location has been identified as one of the top areas in Alabama in need of new churches. This report has been written to assist you in gaining an understanding of where God has gathered concentrations of people in need of Him in order that your church can focus your efforts and resources where He is at work and the need is greatest. May this report assist your church in hearing God's invitation to join Him where He is calling.

Location Summary

Central Street Address 1470-1514 Byron Rd

Zip Code 35769

State Region Northern Region

GIS Latitude 34.644080

GIS Longitude -86.016470

Sitescape Category Townscape

Sitescape Group Small Towns



Top Community Types



Households: 2,057 Percent: 47.22%

Households: 801

Percent: 18.39%

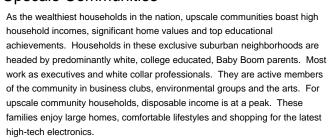
Households: 612

Percent: 14.05%

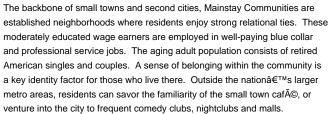
Working Communities

Most residents are high school educated; some have even been to college. Their education affords them lower middle incomes through blue collar jobs in manufacturing, construction, health services, retail, wholesale and food service that provide a stable household economy supporting personal and family pursuits in everyday life. This ethnically diverse mix of single and married homeowners dwells in densely populated areas and small-town suburbs. Adherence to traditional family values and resistance to authority are key aspects of their psychological nature.

Upscale Communities



Mainstay Communities



Top Lifestyle Segments

Steadfast Conservatives

A quietly aging cluster, Steadfast Conservatives is home to mature singles and couples living in midscale urban neighborhoods. Households tend to be white, high school-educated and middle class. Many have begun to empty-nest or are already filled with couples and singles aged 65 years or older. The seniority of many residents does have benefits in the workplace. They earn middle class incomes from skilled jobs in manufacturing, retail and health.



Households: 792 Percent: 18.18%

Grass-roots Living

Located in rural villages and aging industrial towns throughout the Midwest and South. Grass-roots Living consists of a racially diverse mix of couples. families and divorced men and women living in lower-middle-class circumstances. Educational levels are low, and nearly a quarter of households did not finish high school. Those still in the workforce tend to have low-paying jobs in manufacturing, construction or agriculture.



Households: 631 Percent: 14.49%

Professional Urbanites

Professional Urbanites is a haven for aging singles and couples, an upper-middle-class retirement oasis in the metropolitan sprawl. With most residents over the age of 65, these households have already empty-nested, with their children having gone off to college and work. The adults in this cluster boast college degrees with above-average incomes as white-collar professionals and managers in retail, education and health care.



Households: 381 Percent: 8.75%

Evangelscape: Spiritual Indicators

SPIRITUALITY INDICATOR	BAND HHLDS	BAND %
Unreached	2,884	66.19%
Religious but NOT Evangelical	646	14.84%
Spiritual but NOT Evangelical	486	11.15%
Non-Evangelical but NOT Interested	1,764	40.5%

Churchscape: Religious Indicators

SPIRITUALITY INDICATOR	MI RING	RING %
Active Evangelical HHlds	784	18.01%
Inactive Evangelical HHlds	688	15.78%