Location Composition

Category	0-3 MI	3-7 MI	7-10 MI
2010 Population	6,744	2,614	3,685
2010 Households	3,076	1,005	1,425
2010 Group Quarters	223	0	0

N	lissionsca	pe: Cı	ıltural	Bridge	es

Cultural Bridge	#HHIds	%HHlds
Home Personal Computer-HH Own	2,333	76%
McDonald's	1,689	55%
HH Uses Computer For Internet/E-mail	1,666	54%
Non-Presc-For Regular Headaches	1,640	53%
Reading Books	1,595	52%
Watching Diet (Health/Weight)-Presently	1,582	51%
Controlling Diet		
Heartburn/Indigestion Aids/Anti-Nausea-Use	1,492	48%

Getting Involved

This mission site is located in the Northeast of the Baptist Convention of lowa. For more information about this need, contact the regional Church Planting Strategist: Tim Lubinus (tlubinus@bciowa.org)

NOTES:

The Location Summary identifies the center of the smallest ring in the map above. The location data provides various types of identification to better describe the location. The GIS data can be used to map the location in Google maps or Google Earth.

The numbers in the Evangelscape communicate the most compelling reasons why this community needs churches and believers to intercede in missional prayer and activity. This community needs eternal transformation that only comes by way of the gospel and the working of the Holy Spirit.

Churchscape indicators reveal a snapshot of the extent of evangelical presence in the focus community. The last item in this section reveals how many churches are needed in order to have a minimum of one church for every 2000 hhlds (4000-5000 people).

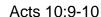
Location Composition: Listed are the total number of people and the total number of households corresponding to each of the three bands indicated on the map on page one.

Cultural bridges are those characteristics that could be used to build relationships with people in the lifestyle group. Various activities, interests, or opinions represented among the consumer behavior characteristics of the lifestyle group offer ways for believers to build relationships with people in the lifestyle group and through that relationship impact them for Christ.

Reaching Oelwein, Iowa

MISSION SITE DIGEST

Inside Location 1 Communities 2 Evangelscape 2 Lifestyles 3 Churchscape 3 Composition 4 Missionscape 4



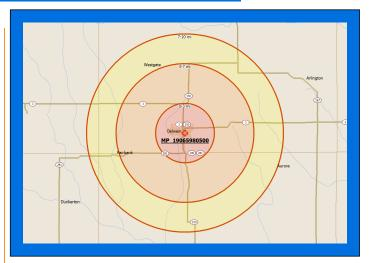
4

Notes

During the night a appeared to vision Paul: a Macedonian man was standing and pleading with him. "Cross over to Macedonia and help us!" After he had seen the vision, we immediately made efforts to set out for Macedonia, concluding that God had called us to evangelize them.

In partnership with:

Intercultural Institute
for Contestual Ministry
www.iicm.net



This location has been identified as one of the areas in lowa in need of new ministries or new churches. This report has been written to assist you in gaining an understanding of where God has gathered concentrations of people in need of Him in order that your church can focus your efforts and resources where He is at work and the need is greatest. May this report assist your church in hearing God's invitation to join Him where He is calling.

Location Summary

Central Street Address 301-399 4th Ave SE Zip Code 50662
State Region Northeast GIS Latitude 42.673110

GIS Longitude -91.907680
Sitescape Category Townscape
Sitescape Group Small Towns



Top Community Types

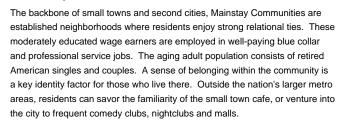


Households: 2,392 Percent: 77.74%

Working Communities

Most residents are high school educated; some have even been to college. Their education affords them lower middle incomes through blue collar jobs in manufacturing, construction, health services, retail, wholesale and food service that provide a stable household economy supporting personal and family pursuits in everyday life. This ethnically diverse mix of single and married homeowners dwells in densely populated areas and small-town suburbs. Adherence to traditional family values and resistance to authority are key aspects of their psychological nature.

Mainstay Communities



Households: 228 Percent: 7.41%



Households: 181 Percent: 5.88%

Country Communities

Land, family and community are central to the day-to-day lives of the people. They work hard to provide a steady, peaceful family life through farming, agriculture, education, mining and service industries. With low levels of education, these primarily white family households earn wages in the lower middle income bracket. Residents live in single-family homes, mobile homes or trailers in rural tracts and neighborhoods. Pickup trucks, sedans and compact cars are the most common vehicles of choice. More than two-thirds are middle-aged households who do not have children living at home.

Evangelscape: Spiritual Indicators

SPIRITUALITY INDICATOR	BAND HHLDS	BAND %
Unreached	2,005	65.17%
Religious but NOT Evangelical	388	12.61%
Spiritual but NOT Evangelical	411	13.36%
Non-Evangelical but NOT Interested	1,206	39.21%

Top Lifestyle Segments

Steadfast Conservatives

(69% Unreached)

A quietly aging cluster, Steadfast Conservatives is home to mature singles and couples living in midscale urban neighborhoods. Households tend to be white, high school-educated and middle class. Many have begun to empty-nest or are already filled with couples and singles aged 65 years or older. The seniority of many residents does have benefits in the workplace. They earn middle class incomes from skilled jobs in manufacturing, retail and health.



Households: 930 Percent: 30.22%

Working Rural Communities

(60% Unreached)

There's a grittiness to life in Working Rural Communities. In these older, industrial towns, aging residents hold skilled blue-collar jobs in manufacturing and construction. Most households are filled with empty-nesting couples, middle-aged families and single seniors. They reside in 40-year-old homes valued at below-average prices. Their inexpensive housing allows their middle-class incomes to go far in these predominantly Midwestern towns.



Households: 923 Percent: 30%

Lower-income Essentials

(68% Unreached)

Lower-income Essentials is dominated by aging seniors and empty-nesting couples of modest means. Although small in absolute numbers, the Native American population here is three times the national average. Concentrated in out-of-the-way towns in the Prairies, residents make do with humble lifestyles. The educational levels are often low, with one in five residents never completing high school-about 40 percent above the U.S. average.



Households: 310 Percent: 10.07%

Churchscape: Religious Indicators

SPIRITUALITY INDICATOR	MI RING	RING %
Active Evangelical HHlds	202	6.56%
Inactive Evangelical HHlds	871	28.30%
# New Ministries/Churches Needed	2	