Location Composition

Category	0-7 MI	7-10 MI	10-15 MI
2010 Population	3,357	2,114	10,502
2010 Households	1,538	903	4,362
2010 Group Quarters	75	0	48

Missionscape: Cultural Bridges

Cultural Bridge	#HHIds	%HHlds
Home Personal Computer-HH Own	1,146	75%
HH Uses Computer For Internet/E-mail	882	57%
McDonald's	857	56%
Watching Diet (Health/Weight)-Presently	856	56%
Controlling Diet		
Non-Presc-For Regular Headaches	831	54%
Reading Books	769	50%
Voted in fed/state/local election	763	50%

Getting Involved

This mission site is located in the Northeast of the Baptist Convention of lowa. For more information about this need, contact the regional Church Planting Strategist: Tim Lubinus (tlubinus@bciowa.org)

NOTES:

The Location Summary identifies the center of the smallest ring in the map above. The location data provides various types of identification to better describe the location. The GIS data can be used to map the location in Google maps or Google Earth.

The numbers in the Evangelscape communicate the most compelling reasons why this community needs churches and believers to intercede in missional prayer and activity. This community needs eternal transformation that only comes by way of the gospel and the working of the Holy Spirit.

Churchscape indicators reveal a snapshot of the extent of evangelical presence in the focus community. The last item in this section reveals how many churches are needed in order to have a minimum of one church for every 2000 hhlds (4000-5000 people).

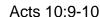
Location Composition: Listed are the total number of people and the total number of households corresponding to each of the three bands indicated on the map on page one.

Cultural bridges are those characteristics that could be used to build relationships with people in the lifestyle group. Various activities, interests, or opinions represented among the consumer behavior characteristics of the lifestyle group offer ways for believers to build relationships with people in the lifestyle group and through that relationship impact them for Christ.

Reaching Northwood, Iowa

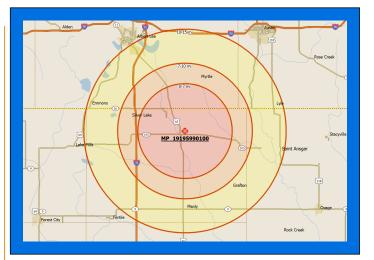
MISSION SITE DIGEST

Inside	
Location	1
Communities	2
Evangelscape	2
Lifestyles	3
Churchscape	3
Composition	4
Missionscape	4
Notes	4



During the night a appeared to vision Paul: a Macedonian man was standing and pleading with him. "Cross over to Macedonia and help us!" After he had seen the vision, we immediately made efforts to set out for Macedonia, concluding that God had called us to evangelize them.





This location has been identified as one of the areas in lowa in need of new ministries or new churches. This report has been written to assist you in gaining an understanding of where God has gathered concentrations of people in need of Him in order that your church can focus your efforts and resources where He is at work and the need is greatest. May this report assist your church in hearing God's invitation to join Him where He is calling.

Location Summary

Sitescape Group

Central Street Address 500-598 11th St N
Zip Code 50459
State Region Northeast
GIS Latitude 43.450130
GIS Longitude -93.217320
Sitescape Category Countryscape



Distant Settlements

Top Community Types

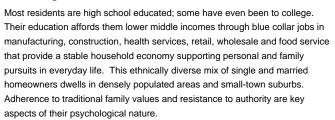


Households: 727 Percent: 47.27%

Country Communities

Land, family and community are central to the day-to-day lives of the people. They work hard to provide a steady, peaceful family life through farming, agriculture, education, mining and service industries. With low levels of education, these primarily white family households earn wages in the lower middle income bracket. Residents live in single-family homes, mobile homes or trailers in rural tracts and neighborhoods. Pickup trucks, sedans and compact cars are the most common vehicles of choice. More than two-thirds are middle-aged households who do not have children living at home.

Working Communities



Households: 363 Percent: 23.6%



Households: 174 Percent: 11.31%

Upscale Communities

As the wealthiest households in the nation, upscale communities boast high household incomes, significant home values and top educational achievements. Households in these exclusive suburban neighborhoods are headed by predominantly white, college educated, Baby Boomer parents. Most work as executives and white collar professionals. They are active members of the community in business clubs, environmental groups and the arts. For upscale community households, disposable income is at a peak. These families enjoy large homes, comfortable lifestyles and shopping for the latest high-tech electronics.

Evangelscape: Spiritual Indicators

SPIRITUALITY INDICATOR	BAND HHLDS	BAND %
Unreached	933	60.68%
Religious but NOT Evangelical	169	10.96%
Spiritual but NOT Evangelical	118	7.7%
Non-Evangelical but NOT Interested	646	42.02%

Top Lifestyle Segments

America's Farmlands

(57% Unreached)

With more than nine times the national average for farmers, America's Farmlands has the highest percentage of farmers in the nation. In these remote communities scattered across the nation, residents are likely to have high school diplomas and middle-class incomes. Many live in older, single-family homes on large plots of land. The population density in this segment is less than one-tenth the national average.



Households: 468 Percent: 30.43%

Steadfast Conservatives

(69% Unreached)

A quietly aging cluster, Steadfast Conservatives is home to mature singles and couples living in midscale urban neighborhoods. Households tend to be white, high school-educated and middle class. Many have begun to empty-nest or are already filled with couples and singles aged 65 years or older. The seniority of many residents does have benefits in the workplace. They earn middle class incomes from skilled jobs in manufacturing, retail and health.



Households: 332 Percent: 21.59%

Hinterland Families

(41% Unreached)

Hinterland Families is a collection of families and couples who've settled in isolated towns and villages throughout the South. These mostly middle-aged households are overwhelmingly white, less educated (one-fifth never completed high school) and working-class. They work in a variety of blue-collar jobs in manufacturing, construction, transportation and agriculture. Though most live in inexpensive houses, one-third reside in mobile homes.



Households: 170 Percent: 11.05%

Churchscape: Religious Indicators

SPIRITUALITY INDICATOR	MI RING	RING %
Active Evangelical HHlds	76	4.93%
Inactive Evangelical HHlds	529	34.39%
# New Ministries/Churches Needed	1	