Location Composition

Category	0-3 MI	3-7 MI	7-10 MI
2010 Population	4,309	1,047	1,829
2010 Households	2,062	430	839
2010 Group Quarters	222	38	0

Missionscape: Cultural Bridges

Cultural Bridge	#HHIds	%HHIds
Home Personal Computer-HH Own	1,618	78%
HH Uses Computer For Internet/E-mail	1,261	61%
Watching Diet (Health/Weight)-Presently	1,143	55%
Controlling Diet		
McDonald's	1,141	55%
Reading Books	1,135	55%
Non-Presc-For Regular Headaches	1,109	54%
Voted in fed/state/local election	1,038	50%

Getting Involved

This mission site is located in the Northwest of the Baptist Convention of Iowa. For more information about this need, contact the regional Church Planting Strategist: Tim Lubinus (tlubinus@bciowa.org)

NOTES:

The Location Summary identifies the center of the smallest ring in the map above. The location data provides various types of identification to better describe the location. The GIS data can be used to map the location in Google maps or Google Earth.

The numbers in the Evangelscape communicate the most compelling reasons why this community needs churches and believers to intercede in missional prayer and activity. This community needs eternal transformation that only comes by way of the gospel and the working of the Holy Spirit.

Churchscape indicators reveal a snapshot of the extent of evangelical presence in the focus community. The last item in this section reveals how many churches are needed in order to have a minimum of one church for every 2000 hhlds (4000-5000 people).

Location Composition: Listed are the total number of people and the total number of households corresponding to each of the three bands indicated on the map on page one.

Cultural bridges are those characteristics that could be used to build relationships with people in the lifestyle group. Various activities, interests, or opinions represented among the consumer behavior characteristics of the lifestyle group offer ways for believers to build relationships with people in the lifestyle group and through that relationship impact them for Christ.

Reaching Jefferson, Iowa

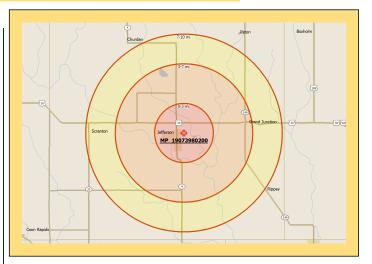
MISSION SITE DIGEST

Inside Location Communities 2 Evangelscape 2 3 Lifestyles 3 Churchscape Composition 4 Missionscape 4 Notes 4

Acts 10:9-10

During the night a vision appeared to Paul: a Macedonian man was standing and with pleading him. "Cross over to Macedonia and help us!" After he had seen the vision, we immediately made efforts to set out for Macedonia, concluding that God had called us to evangelize them.





This location has been identified as one of the areas in lowa in need of new ministries or new churches. This report has been written to assist you in gaining an understanding of where God has gathered concentrations of people in need of Him in order that your church can focus your efforts and resources where He is at work and the need is greatest. May this report assist your church in hearing God's invitation to join Him where He is calling.

Location Summary

Central Street Address 200-298 E Monroe St Zip Code 50129

State Region Northwest GIS Latitude 42.013410

GIS Longitude -94.372790

Sitescape Category Townscape

Sitescape Group Small Towns



Top Community Types



Households: 867 Percent: 42.09%

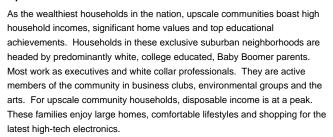
Households: 409

Percent: 19.85%

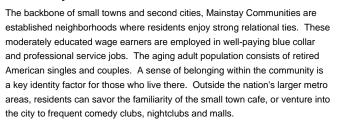
Working Communities

Most residents are high school educated; some have even been to college. Their education affords them lower middle incomes through blue collar jobs in manufacturing, construction, health services, retail, wholesale and food service that provide a stable household economy supporting personal and family pursuits in everyday life. This ethnically diverse mix of single and married homeowners dwells in densely populated areas and small-town suburbs. Adherence to traditional family values and resistance to authority are key aspects of their psychological nature.

Upscale Communities



Mainstay Communities



Households: 375 Percent: 18.2%

Top Lifestyle Segments

Working Rural Communities (60)

(60% Unreached)

There's a grittiness to life in Working Rural Communities. In these older, industrial towns, aging residents hold skilled blue-collar jobs in manufacturing and construction. Most households are filled with empty-nesting couples, middle-aged families and single seniors. They reside in 40-year-old homes valued at below-average prices. Their inexpensive housing allows their middle-class incomes to go far in these predominantly Midwestern towns.



Households: 426 Percent: 20.68%

Steadfast Conservatives

(69% Unreached)

A quietly aging cluster, Steadfast Conservatives is home to mature singles and couples living in midscale urban neighborhoods. Households tend to be white, high school-educated and middle class. Many have begun to empty-nest or are already filled with couples and singles aged 65 years or older. The seniority of many residents does have benefits in the workplace. They earn middle class incomes from skilled jobs in manufacturing, retail and health.



Households: 230 Percent: 11.17%

Small-town Success

(69% Unreached)

Small-town Success is typically home to the families of the most prominent citizens in their exurban communities. White-collar, college educated and upscale, they live in recently developed subdivisions outside the nation's beltways in the Midwest and West. Most of these households contain white, middle-aged working couples who have positions as executives and professionals in health care, retail and education.



Households: 182 Percent: 8.83%

Evangelscape: Spiritual Indicators

SPIRITUALITY INDICATOR	BAND HHLDS	BAND %
Unreached	1,344	65.18%
Religious but NOT Evangelical	252	12.21%
Spiritual but NOT Evangelical	258	12.5%
Non-Evangelical but NOT Interested	835	40.47%

Churchscape: Religious Indicators

SPIRITUALITY INDICATOR	MI RING	RING %
Active Evangelical HHlds	180	8.71%
Inactive Evangelical HHlds	537	26.02%
# New Ministries/Churches Needed	1	