Location Composition

Category	0-7 MI	7-10 MI	10-15 MI
2010 Population	5,028	2,233	4,954
2010 Households	1,961	855	2,094
2010 Group Quarters	170	0	0

Missionscape: Cultural Bridges

Cultural Bridge	#HHIds	%HHIds
Home Personal Computer-HH Own	1,435	73%
HH Uses Computer For Internet/E-mail	1,110	57%
McDonald's	1,097	56%
Watching Diet (Health/Weight)-Presently	1,092	56%
Controlling Diet		
Non-Presc-For Regular Headaches	1,067	54%
Voted in fed/state/local election	982	50%
Reading Books	956	49%

Getting Involved

This mission site is located in the Southeast of the Baptist Convention of Iowa. For more information about this need, contact the regional Church Planting Strategist: Tim Lubinus (tlubinus@bciowa.org)

NOTES:

The Location Summary identifies the center of the smallest ring in the map above. The location data provides various types of identification to better describe the location. The GIS data can be used to map the location in Google maps or Google Earth.

The numbers in the Evangelscape communicate the most compelling reasons why this community needs churches and believers to intercede in missional prayer and activity. This community needs eternal transformation that only comes by way of the gospel and the working of the Holy Spirit.

Churchscape indicators reveal a snapshot of the extent of evangelical presence in the focus community. The last item in this section reveals how many churches are needed in order to have a minimum of one church for every 2000 hhlds (4000-5000 people).

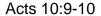
Location Composition: Listed are the total number of people and the total number of households corresponding to each of the three bands indicated on the map on page one.

Cultural bridges are those characteristics that could be used to build relationships with people in the lifestyle group. Various activities, interests, or opinions represented among the consumer behavior characteristics of the lifestyle group offer ways for believers to build relationships with people in the lifestyle group and through that relationship impact them for Christ.

Reaching Bloomfield, Iowa

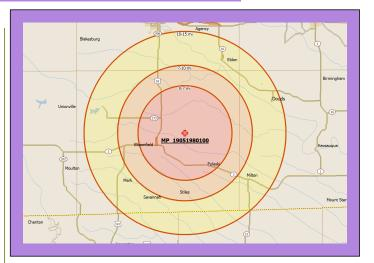
MISSION SITE DIGEST

Inside	
Location	1
Communities	2
Evangelscape	2
Lifestyles	3
Churchscape	3
Composition	4
Missionscape	4
Notes	4



During the night a appeared to vision Paul: a Macedonian man was standing and pleading with him. "Cross over to Macedonia and help us!" After he had seen the vision, we immediately made efforts to set out for Macedonia, concluding that God had called us to evangelize them.





This location has been identified as one of the areas in lowa in need of new ministries or new churches. This report has been written to assist you in gaining an understanding of where God has gathered concentrations of people in need of Him in order that your church can focus your efforts and resources where He is at work and the need is greatest. May this report assist your church in hearing God's invitation to join Him where He is calling.

Location Summary

Central Street Address 301-399 E Locust St Zip Code 52537

State Region Southeast

GIS Latitude 40.752800 GIS Longitude -92.411650

Sitescape Category Countryscape

Sitescape Group Remote Areas



Top Community Types

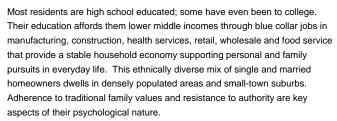


Households: 1,130 Percent: 57.71%

Country Communities

Land, family and community are central to the day-to-day lives of the people. They work hard to provide a steady, peaceful family life through farming, agriculture, education, mining and service industries. With low levels of education, these primarily white family households earn wages in the lower middle income bracket. Residents live in single-family homes, mobile homes or trailers in rural tracts and neighborhoods. Pickup trucks, sedans and compact cars are the most common vehicles of choice. More than two-thirds are middle-aged households who do not have children living at home.

Working Communities



Households: 471 Percent: 24.06%



Households: 224 Percent: 11.44%

Mainstay Communities

The backbone of small towns and second cities, Mainstay Communities are established neighborhoods where residents enjoy strong relational ties. These moderately educated wage earners are employed in well-paying blue collar and professional service jobs. The aging adult population consists of retired American singles and couples. A sense of belonging within the community is a key identity factor for those who live there. Outside the nation's larger metro areas, residents can savor the familiarity of the small town cafe, or venture into the city to frequent comedy clubs, nightclubs and malls.

Top Lifestyle Segments

America's Farmlands

(57% Unreached)

With more than nine times the national average for farmers, America's Farmlands has the highest percentage of farmers in the nation. In these remote communities scattered across the nation, residents are likely to have high school diplomas and middle-class incomes. Many live in older, single-family homes on large plots of land. The population density in this segment is less than one-tenth the national average.



Households: 868 Percent: 44.33%

Steadfast Conservatives

(69% Unreached)

A quietly aging cluster, Steadfast Conservatives is home to mature singles and couples living in midscale urban neighborhoods. Households tend to be white, high school-educated and middle class. Many have begun to empty-nest or are already filled with couples and singles aged 65 years or older. The seniority of many residents does have benefits in the workplace. They earn middle class incomes from skilled jobs in manufacturing, retail and health.



Households: 376 Percent: 19.2%

Hinterland Families

(41% Unreached)

Hinterland Families is a collection of families and couples who've settled in isolated towns and villages throughout the South. These mostly middle-aged households are overwhelmingly white, less educated (one-fifth never completed high school) and working-class. They work in a variety of blue-collar jobs in manufacturing, construction, transportation and agriculture. Though most live in inexpensive houses, one-third reside in mobile homes.



Households: 164 Percent: 8.38%

Evangelscape: Spiritual Indicators

SPIRITUALITY INDICATOR	BAND HHLDS	BAND %
Unreached	1,179	60.1%
Religious but NOT Evangelical	197	10.03%
Spiritual but NOT Evangelical	128	6.51%
Non-Evangelical but NOT Interested	854	43.56%

Churchscape: Religious Indicators

MI RING	RING %
318	16.20%
462	23.57%
1	
	318