Location Composition

Category	0-3 MI	3-7 MI	7-10 MI
2010 Population	8,065	5,196	1,766
2010 Households	4,251	2,710	855
2010 Group Quarters	342	61	241

Missionsca	be: Cultural	Bridges

Cultural Bridge	#HHIds	%HHIds
Home Personal Computer-HH Own	2,902	68%
McDonald's	2,384	56%
Heartburn/Indigestion Aids/Anti-Nausea-Use	2,275	54%
Non-Presc-For Regular Headaches	2,233	53%
Reading Books	2,121	50%
Watching Diet (Health/Weight)-Presently	2,109	50%
Controlling Diet		
HH Uses Computer For Internet/E-mail	1,973	46%

Getting Involved

This mission site is located in the Region One of the Baptist State Convention of Michigan. For more information about this need, contact the regional Church Planting Strategist: convention office (info@bscm.org)

NOTES:

The Location Summary identifies the center of the smallest ring in the map above. The location data provides various types of identification to better describe the location. The GIS data can be used to map the location in Google maps or Google Earth.

The numbers in the Evangelscape communicate the most compelling reasons why this community needs churches and believers to intercede in missional prayer and activity. This community needs eternal transformation that only comes by way of the gospel and the working of the Holy Spirit.

Churchscape indicators reveal a snapshot of the extent of evangelical presence in the focus community. The last item in this section reveals how many churches are needed in order to have a minimum of one church for every 2000 hhlds (4000-5000 people).

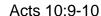
Location Composition: Listed are the total number of people and the total number of households corresponding to each of the three bands indicated on the map on page one.

Cultural bridges are those characteristics that could be used to build relationships with people in the lifestyle group. Various activities, interests, or opinions represented among the consumer behavior characteristics of the lifestyle group offer ways for believers to build relationships with people in the lifestyle group and through that relationship impact them for Christ.

Reaching Ironwood, Michigan

MISSION SITE DIGEST

Inside Location 1 Communities 2 Evangelscape 2 Lifestyles 3 Churchscape 3 Composition 4 Missionscape 4

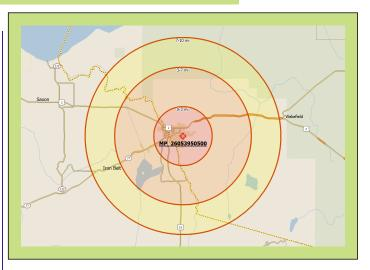


4

Notes

During the night a vision appeared to Paul: a Macedonian man was standing and with pleading him. "Cross over to Macedonia and help us!" After he had seen the vision, we immediately made efforts to set out for Macedonia, concluding that God had called us to evangelize them.





This location has been identified as one of the areas in Michigan in need of new ministries or new churches. This report has been written to assist you in gaining an understanding of where God has gathered concentrations of people in need of Him in order that your church can focus your efforts and resources where He is at work and the need is greatest. May this report assist your church in hearing God's invitation to join Him where He is calling.

Location Summary

Central Street Address 82-98 Aurora Location

Zip Code 49938

State Region Region One

GIS Latitude 46.453390 GIS Longitude -90.146610

Sitescape Category Townscape

Sitescape Group Small Towns



Top Community Types

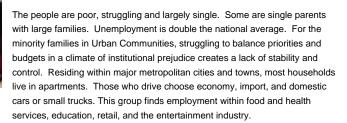


Households: 2,826 Percent: 66.48%

Working Communities

Most residents are high school educated; some have even been to college. Their education affords them lower middle incomes through blue collar jobs in manufacturing, construction, health services, retail, wholesale and food service that provide a stable household economy supporting personal and family pursuits in everyday life. This ethnically diverse mix of single and married homeowners dwells in densely populated areas and small-town suburbs. Adherence to traditional family values and resistance to authority are key aspects of their psychological nature.

Urban Communities







Households: 423 Percent: 9.95%

Mainstay Communities

The backbone of small towns and second cities, Mainstay Communities are established neighborhoods where residents enjoy strong relational ties. These moderately educated wage earners are employed in well-paying blue collar and professional service jobs. The aging adult population consists of retired American singles and couples. A sense of belonging within the community is a key identity factor for those who live there. Outside the nation's larger metro areas, residents can savor the familiarity of the small town cafe, or venture into the city to frequent comedy clubs, nightclubs and malls.

Evangelscape: Spiritual Indicators

SPIRITUALITY INDICATOR	BAND HHLDS	BAND %
Unreached	2,870	67.51%
Religious but NOT Evangelical	567	13.34%
Spiritual but NOT Evangelical	596	14.03%
Non-Evangelical but NOT Interested	1,707	40.15%

Top Lifestyle Segments

Lower-income Essentials

(68% Unreached)

Lower-income Essentials is dominated by aging seniors and empty-nesting couples of modest means. Although small in absolute numbers, the Native American population here is three times the national average. Concentrated in out-of-the-way towns in the Prairies, residents make do with humble lifestyles. The educational levels are often low, with one in five residents never completing high school-about 40 percent above the U.S. average.



Households: 1,219 Percent: 28.68%

Steadfast Conservatives

(69% Unreached)

A quietly aging cluster, Steadfast Conservatives is home to mature singles and couples living in midscale urban neighborhoods. Households tend to be white, high school-educated and middle class. Many have begun to empty-nest or are already filled with couples and singles aged 65 years or older. The seniority of many residents does have benefits in the workplace. They earn middle class incomes from skilled jobs in manufacturing, retail and health.



Households: 861 Percent: 20.25%

Rugged Rural Style

(58% Unreached)

Rugged Rural Style consists of some of the most isolated communities in America. In these rural working-class households across the Southwest and Western states, predominantly older married couples and retirees live in aging houses and mobile homes. Those still working have blue-collar jobs in construction, manufacturing and agriculture-the cluster has more than four times as many farmers as the general population.



Households: 407 Percent: 9.57%

Churchscape: Religious Indicators

SPIRITUALITY INDICATOR	MI RING	RING %
Active Evangelical HHlds	173	4.07%
Inactive Evangelical HHlds	1,208	28.41%
# New Ministries/Churches Needed	2	