Location Composition

Category	0-1.5 MI	1.5-3 MI	3-7 MI
2010 Population	18,217	56,730	256,885
2010 Households	7,322	24,162	104,859
2010 Group Quarters	256	3,592	3,806

Wildelig Cape. Caltaral Bridge	Missionscape	e: Cultural	Bridges
--------------------------------	--------------	-------------	----------------

Cultural Bridge	#HHIds	%HHlds
Home Personal Computer-HH Own	4,561	62%
McDonald's	3,997	55%
Reading Books	3,624	49%
Watching Diet (Health/Weight)-Presently	3,559	49%
Controlling Diet		
Urban Contemporary	3,410	47%
Non-Presc-For Regular Headaches	3,273	45%
Movies-Genre-Comedy	3,104	42%

Getting Involved

This mission site is located in the Region 6: Central Piedmont of the Baptist State Convention of North Carolina. For more information about this need, contact: Shirley Sells

(ssells@ncbaptist.org)

NOTES:

The Location Summary identifies the center of the smallest ring in the map above. The location data provides various types of identification to better describe the location. The GIS data can be used to map the location in Google maps or Google Earth.

The numbers in the Evangelscape communicate the most compelling reasons why this community needs churches and believers to intercede in missional prayer and activity. This community needs eternal transformation that only comes by way of the gospel and the working of the Holy Spirit.

Churchscape indicators reveal a snapshot of the extent of evangelical presence in the focus community.

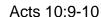
Location Composition: Listed are the total number of people and the total number of households corresponding to each of the three bands indicated on the map on page one.

Cultural bridges are those characteristics that could be used to build relationships with people in the lifestyle group. Various activities, interests, or opinions represented among the consumer behavior characteristics of the lifestyle group offer ways for believers to build relationships with people in the lifestyle group and through that relationship impact them for Christ.

Reaching Charlotte, NC

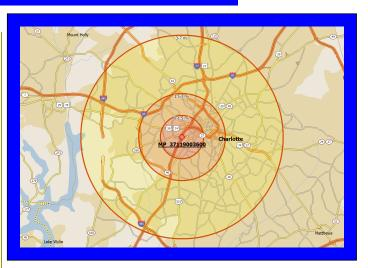
MISSION SITE DIGEST

Inside	
Location	1
Communities	2
Evangelscape	2
Lifestyles	3
Churchscape	3
Composition	4
Missionscape	4
Notes	4



During the night a vision appeared to Paul: a Macedonian man was standing and with pleading him. "Cross over to Macedonia and help us!" After he had seen the vision, we immediately made efforts to set out for Macedonia, concluding that God had called us to evangelize them.





This location has been identified as one of the areas in North Carolina in need of new ministries or new churches. This report has been written to assist you in gaining an understanding of where God has gathered concentrations of people in need of Him in order that your church can focus your efforts and resources where He is at work and the need is greatest. May this report assist your church in hearing God's invitation to join Him where He is calling.

Location Summary

Central Street Address 1251 Fordham Rd

Zip Code 28208

State Region Region 6: Central

Piedmont

GIS Latitude 35.217970 GIS Longitude -80.878650

Sitescape Category Suburbscape

Sitescape Group Medium Suburbs



Top Community Types

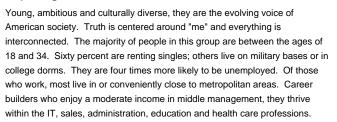


Households: 5,041 Percent: 68.86%

Urban Communities

The people are poor, struggling and largely single. Some are single parents with large families. Unemployment is double the national average. For the minority families in Urban Communities, struggling to balance priorities and budgets in a climate of institutional prejudice creates a lack of stability and control. Residing within major metropolitan cities and towns, most households live in apartments. Those who drive choose economy, import, and domestic cars or small trucks. This group finds employment within food and health services, education, retail, and the entertainment industry.

Aspiring Communities



Households: 1,940 Percent: 26.5%



Households: 165 Percent: 2.25%

Upscale Communities

As the wealthiest households in the nation, upscale communities boast high household incomes, significant home values and top educational achievements. Households in these exclusive suburban neighborhoods are headed by predominantly white, college educated, Baby Boomer parents. Most work as executives and white collar professionals. They are active members of the community in business clubs, environmental groups and the arts. For upscale community households, disposable income is at a peak. These families enjoy large homes, comfortable lifestyles and shopping for the latest high-tech electronics.

Evangelscape: Spiritual Indicators

SPIRITUALITY INDICATOR	BAND HHLDS	BAND %
Unreached	5,246	71.65%
Religious but NOT Evangelical	2,105	28.75%
Spiritual but NOT Evangelical	359	4.9%
Non-Evangelical but NOT Interested	2,898	39.58%

Top Lifestyle Segments

Struggling City Centers

(68% Unreached)

Struggling City Centers consists of very low-income households living in city neighborhoods. Home to the highest concentration of African-Americans in the nation-nearly 90 percent of all households-the cluster faces hard economic challenges. One-third of households haven't finished high school, with a similar percentage containing single-parent families. One in five adults are under 35 years old and the median household income is only half the national average



Households: 2,081 Percent: 28.43%

Minority Metro Communities

(74% Unreached)

Minority Metro Communities reflects the nation's growing African-American middle class. With nearly three-quarters of the residents African-American and half the households earning more than \$50,000, this cluster is a testament to high educational achievement and professional employment among African-Americans. Concentrated in inner-ring suburbs, these households earn above-average incomes from a mix of service industry and white-collar jobs.



Households: 1,508 Percent: 20.6%

African-American Neighborhoods (70% Unreached)

Young, working-class city dwellers make up African-American Neighborhoods. About three-quarters of the households are African-American and one in four adults is under 35 years old. This is an economically challenged area characterized by relatively high unemployment, low educational levels and single-parent families. A majority of residents have completed high school or some college, and most are earning their paychecks through jobs in health, education and food service.



Households: 1,365 Percent: 18.64%

Churchscape: Religious Indicators

SPIRITUALITY INDICATOR	MI RING	RING %
Active Evangelical HHlds	911	12.44%
Inactive Evangelical HHlds	1,164	15.90%